## Appendix G Air Quality Monitoring Results

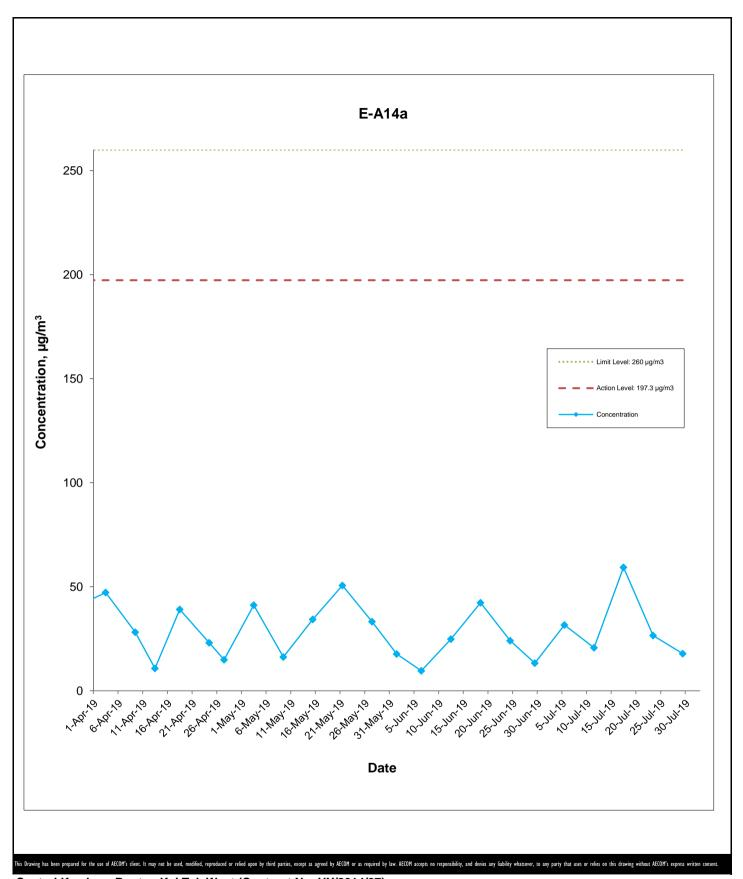
## 24-hour TSP Monitoring Results at Station E-A14a (Block B, Merit Industrial Centre)

	Weather	Air	Atmospheric	Flow F	Rate (m³/min.)	Av. flow	Total vol.	Filter W	eight (g)	Particulate	Elaps	e Time	Sampling	Conc.
Date	Condition	Temp. (°C)	Pressure (hPa)	Initial	Final	(m³/min)	(m <sup>3</sup> )	Initial	Final	weight(g)	Initial	Final	Time(hrs.)	(µg/m³)
5-Jul-19	Cloudy	29.5	1004.9	1.34	1.34	1.34	1931.0	2.6836	2.7446	0.0610	8298.32	8322.32	24.00	31.6
11-Jul-19	Sunny	28.8	1007.5	1.34	1.34	1.34	1931.0	2.7035	2.7435	0.0400	8322.32	8346.32	24.00	20.7
17-Jul-19	Cloudy	30.5	1001.4	1.34	1.34	1.34	1931.0	2.7160	2.8306	0.1146	8346.32	8370.32	24.00	59.3
23-Jul-19	Sunny	29.5	1005.3	1.34	1.34	1.34	1931.0	2.6868	2.7380	0.0512	8370.32	8394.32	24.00	26.5
29-Jul-19	Sunny	28.8	1006.6	1.34	1.34	1.34	1931.0	2.6944	2.7289	0.0345	8394.32	8418.32	24.00	17.9
													Average	31.2
													Minimum	17.9
													Maximum	59.3

# **Appendix G Air Quality Monitoring Results**

# 1-hour TSP Monitoring Results at Station E-A14a (Block B, Merit Industrial Centre)

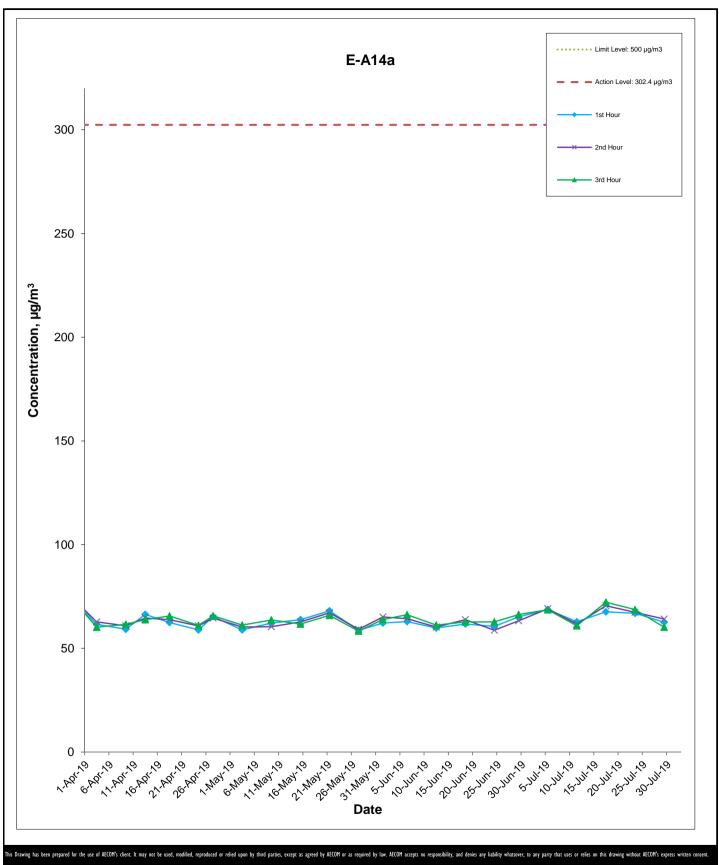
	Start		1st Hour	2nd Hour	3rd Hour
	Time	Weather	Conc.	Conc.	Conc.
Date	(hh:mm)	Condition	(µg/m³)	(µg/m³)	(µg/m <sup>3</sup> )
5-Jul-19	10:50	Cloudy	68.7	69.1	68.6
11-Jul-19	12:40	Fine	62.8	61.7	60.9
17-Jul-19	11:35	Sunny	67.6	70.5	72.2
23-Jul-19	13:00	Sunny	66.9	67.4	68.7
29-Jul-19	13:20	Sunny	62.6	64.1	60.2
				Average	66.1
				Min	60.2
				Max	72.2



Central Kowloon Route - Kai Tak West (Contract No. HY/2014/07)



Date: August 2019 Appendix G

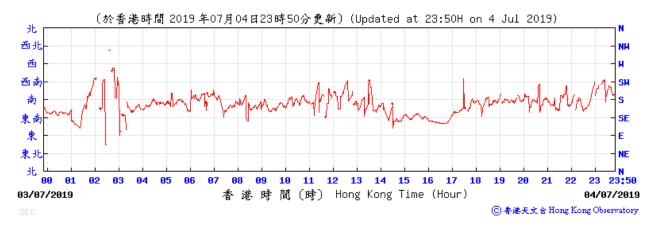


Central Kowloon Route - Kai Tak West (Contract No. HY/2014/07)

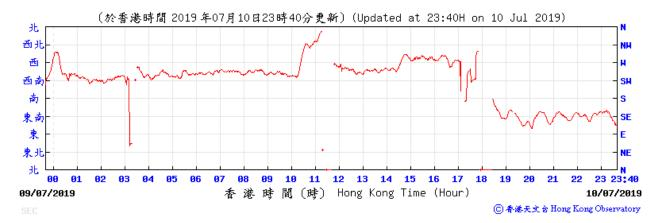


Date: August 2019 Appendix G

#### Data of Wind Direction Extracted from Kai Tak Wind Station of the Hong Kong Observatory



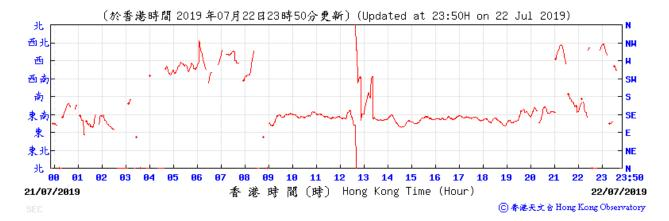


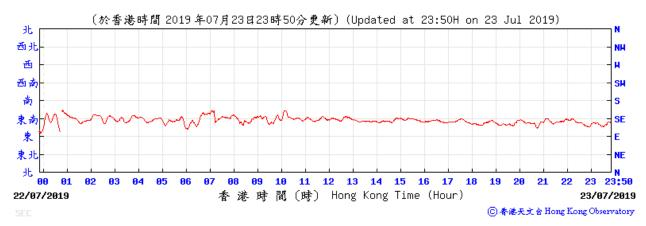


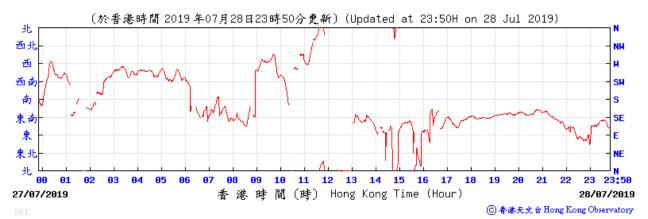














### Data of Wind Speed Extracted from Kai Tak Wind Station of the Hong Kong Observatory

